

Figure 1: Tweed Heads South Public School



Figure 2: Existing TRHS crossover and THSPS crossover (to be removed) Building C to be demolished



Figure 3: Existing THSPS looking West



Figure 4: View of existing Building A and entry into reception/staff administration



Figure 5: View of Existing Building B from Heffron Street



Figure 6: View of Existing Building C (green roof) from Heffron Street




Figure 7: View of Building A (left – two storey coloured mural), Building F (smaller mural), basketball court and Building B in the distance




Figure 8: View of informal carparking area and OSHC building in the distance.



Figure 9: View from Oxley Lane of the school, including the location of proposed building (Building 1)



Figure 10: View of existing Building E and outdoor play area




Figure 11: current informal pick up area (building A in background)



Figure 12: Building C - to be demolished